

basic education

Department:
Basic Education
REPUBLIC OF SOUTH AFRICA

NATIONAL SENIOR CERTIFICATE

GRADE 11

GEOGRAPHY P2

EXEMPLAR 2013

MARKS: 100

TIME: 1½ hours

LEARNER'S NAME:

QUESTIONS	Q1	Q2	Q3	Q4	TOTAL
MARKER					
MODERATOR					
MARK SCORED					
POSSIBLE MARK	20	20	40	20	100

This question paper consists of 11 pages and 1 page for rough work.

RESOURCE MATERIAL

- 1. An extract from topographical map 2829AC HARRISMITH.
- 2. Orthophoto map 2829AC 3 HARRISMITH.
- 3. **NOTE:** The resource material must be collected by the schools for their own use.

INSTRUCTIONS AND INFORMATION

- 1. Write your name in the space provided on the cover page.
- 2. Answer ALL the questions in the spaces provided in this question paper.
- 3. You are supplied with a 1:50 000 topographical map 2829AC of HARRISMITH and an orthophoto map of a part of the mapped area.
- 4. You must hand the topographical map and the orthophoto map to the invigilator at the end of this examination session.
- 5. You must use the blank page at the back of this question paper for all rough work and calculations. Do NOT detach this page from the question paper.
- 6. Show ALL calculations and formulae where applicable. Marks will be allocated for this.
- 7. You may use a non-programmable calculator.
- 8. The following English terms and their Afrikaans translations are shown on the topographical map:

ENGLISHAFRIKAANSDiggingsUitgrawingsCaravan parkKaravaanparkSewage worksRioolwerkeGolf courseGholfbaanWetlandVlei

QUESTION 1: MULTIPLE-CHOICE QUESTIONS

The questions below are based on the 1:50 000 topographical map 2829AC HARRISMITH, as well as the orthophoto map of a part of the mapped area. Various options are provided as possible answers to the following questions. Choose the answer and write only the letter (A–D) in the block next to each question.

1.1	The	e main agricultural activity around Harrismith is	
	A B C D	crop farming. fruit farming. cattle farming. chicken farming.	
1.2	The	e recreational feature marked 1 on the orthophoto map is a	
	A B C D	park. nature reserve. golf course. plantation.	
1.3	Wh	ich town is approximately 60 km from Harrismith?	
	A B C D	Van Reenen Warden Witsieshoek Kestell	
1.4	The	e Sterkfontein Dam is to the of the town of Harrismith.	
	A B C D	south-west south-east south west	
1.5	The	e map index to the south of 2829AC is	
	A B C D	2828DB. 2829CA. 2828BD. 2829CB.	
1.6	The	e river in block C2 on the topographical map flows in a direction.	
	A B C D	south-easterly north-easterly southerly north-westerly	

Geography/P2	4
	NSC – Grade 11 Exempla

1.7	The scale of the	orthophoto	map	is .	ti	imes	larger	than	the	scale	of	the
	topographical map).										

A 5

B 10

C 20

D 40

1.8	The road on the topographical map that links Harrismith to Warden and Van
	Reenen is a/an road.

A secondary

B main

C arterial


D national

- 1.9 **11** on the orthophoto map is a/an ...
 - A recreational area.
 - B residential zone (suburb).
 - C industrial area.
 - D cultivated land.
- 1.10 The feature labelled **E** on the topographical map is (a) ...
 - A dry pan.
 - B dry lake.
 - C marsh and vlei.
 - D non-perennial river.

(10 x 2) [20]

QUESTION 2: MAP CALCULATIONS


2.1 Harrismith holds an annual marathon that involves contestants running via Platberg. Study both the photograph of Platberg below and the area covered by blocks **A/B10**, **11**, **12** and **13** on the topographical map before answering the questions that follow.



2.1.1	Identify the landform named Platberg.
	(1 x 1)
2.1.2	Identify the shape of the slope that the contestants will be running up between points C and D (blocks A/B10) on the topographical map. Explain your answer with reference to the contour lines on the map.
	Slope
	Explanation
	(2 x 1)
2.1.3	Calculate the average gradient of the slope between spot height 1797 and spot height 2263 in block A10 on the topographical map. Show ALL calculations.
	(6 x 1)
Calculat the topo	e the area of land covered by the orthophoto map (indicated in red on graphic map) in km ² . Show ALL calculations.

2.3 Refer to the feature labelled Blokhuis (4) on the orthophoto map.

Draw a cross section of the feature from 2 to 3 on the axes below.



(12 x ½) (6) **[20]**

QUESTION 3: APPLICATION AND INTERPRETATION

3.1	Name TW	O ways in	which the	e residents	of	Harrismith	and it	ts :	surroundir	ηg
	area can b	penefit from	the Sterkf	ontein Dam	۱.					

(2 x 2) (4)

3.2 Refer to Nuwejaarspruit in block **G2** on the topographical map. Is this a perennial or non-perennial river? Give ONE reason for your answer.

Type of river

Reason

 $(2 \times 2) \qquad (4)$

3.3 Harrismith is a very old town. Support this statement with ONE piece of evidence from the map.

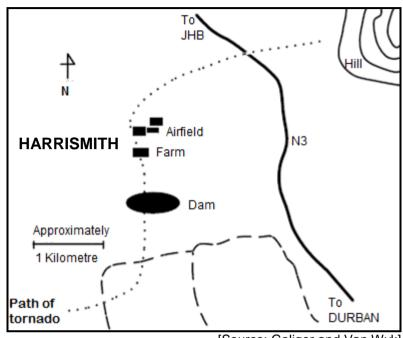
(1 x 2) (2)

	the dominant/main primary activity practised in blocks H1 and H2 .
3.4.1	Identify the dominant/main primary activity referred to above.
	(1 x 2)
3.4.2	Explain how the environment is likely to be affected by this activity named in QUESTION 3.4.1 in a negative way.
	(1 x 2)
3.4.3	What can the local government of Harrismith do to beautify the area affected by the primary activity named in QUESTION 3.4.1?
	(1 x 2)
3.4.4	Name ONE other primary activity visible on the topographic map. Also give the block reference number of the primary activity that you have named.
	Primary activity
	Block reference number
	(2 x 2)
3.4.5	Named any ONE tertiary activity visible on the topographic map. Also give the block reference number of the tertiary activity that you have named.
	Tertiary activity
	Block reference number

5 Refer to	the N3.
3.5.1	Why does the N3 NOT pass through Harrismith?
	(1 x 2)
3.5.2	State ONE disadvantage for businesses of the N3 not passing through Harrismith.
	(1 x 2)
Refer to	3 on the orthophoto map.
3.6.1	Which slope element/form is found at 3?
	(1 x 2)
3.6.2	Which slope element/form is absent on the slope between 3 and 4?
	(1 x 2)
Refer to	the orthophoto map.
3.7.1	What type of photograph is used to compile an orthophoto map?
	(1 x 2)
3.7.2	Give ONE advantage of using an orthophoto map.
	(1 x 2)
3.7.3	Was the photograph used to compile the orthophoto map taken before or after midday (12:00). Give ONE reason for your answer.
	Time
	Reason
	(2 x 2)

QUESTION 4: GEOGRAPHICAL INFORMATION SYSTEMS (GIS)

4.1 Study the map below (**FIGURE 4.1**) which shows the path of the tornado that tore through Harrismith a few years ago. Many data layers were used to draw this map.



[Source: Goliger and Van Wyk] FIGURE 4.1

4.1.1 Define the term *data layering*.

(1 x 2) (2)

4.1.2 Name ONE data layer visible on the map (**FIGURE 4.1**).

(1 x 2) (2)

4.2 Name the vehicle used to capture remote pictures of the Earth from outer space.

(1 x 2) (2)

4.3 Study the photo (**FIGURE 4.3**) of the N3 that bypasses Harrismith and connects Durban and Johannesburg.



[Source: Google]

FIGURE 4.3

4.3.1	Differentiate between spatial data and attribute data.
	(2 x 2)
4.3.2	What type of spatial object (point, line or polygon) is the road?
	(1 x 2
4.3.3	Name ONE attribute that can be captured for the N3.
	(1 x 3
	how GIS could assist with the placement of a McDonalds restaurar to the town of Harrismith.
	(2 x 2

4.5	Does the orthophoto map of Harrismith display a high or a low resolution? Give
	ONE reason for your answer.

Resolution

Reason

(2 x 2) (4) **[20]**

TOTAL: 100

ROUGHWORK AND CALCULATIONS