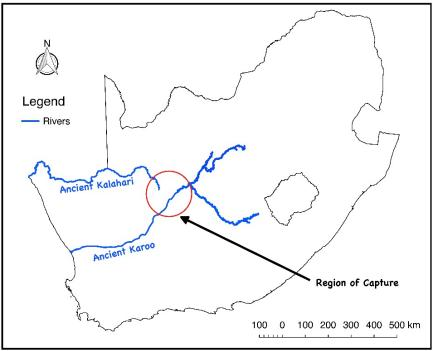
Map 3: Before river capture



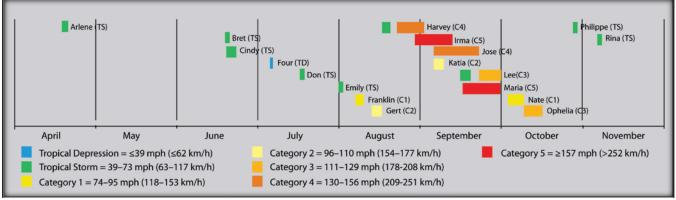
[Source adapted from: How on Earth? Terence McCarthy, 2009]

Photograph 1: GIS-generated map of Colesberg



[Source: Examiner]

Figure 2: Hurricane timeline – 2017



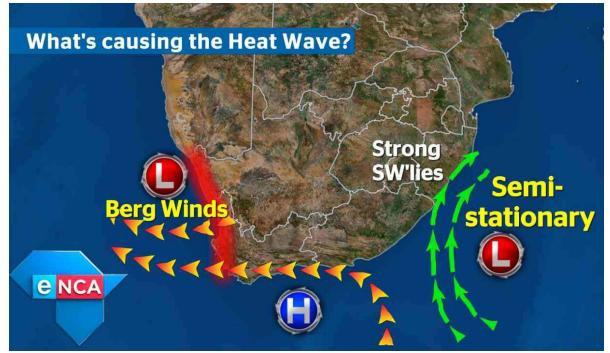
[Source: <https://en.wikipedia.org/wiki/Timeline_of_the_2017 Atlantic hurricane season>]

Photograph 3: Satellite image of hurricane Harvey



[Source: <https://www.nesdis.noaa.gov 1>]

Photograph 4: Weather advisory report on berg winds



[Source: <https://www.enca.com>]

Photograph 5: Rural area, South Africa




[Source: C. Nel]

Photograph 7: Walter Sisulu Square of Dedication (upgrade completed)



[Source: Examiner's photograph]

Photograph 9: Urban farms



[Source: Engineering Weekly]